



# Cal/Val synergies for desert dust modeling studies

Vassilis Amiridis / Eleni Marinou on behalf of the National Observatory of Athens 2<sup>nd</sup> ESA EarthCARE Validation Workshop 25-28 May 2021 (online)

ESA UNCLASSIFIED – For ESA Official Use Only





The synergy of ground-based / airborne / EarthCARE collocated measurements from Cal/Val campaigns can be used beyond the Cal/Val objectives



### **Potential Applications for desert dust research**



Development and evaluation of new products from EarthCARE. Here, we discuss the potential for deriving products for desert dust research that can be used to:

- **Develop climate datasets by bridging EarthCARE with CALIPSO:** Dust can be distinguished from other aerosol types through depolarization and has weak wavelength dependence for dust.
- Use for data assimilation in SDS-WAS systems
- Support studies on new parameterizations for representing physical processes in desert dust models
- Develop a dust deposition product, critical for studies on biogeochemical cycles
- **Perform closure studies for the radiative impact of dust** and associated impacts on atmospheric dynamics
- Promote data assimilation of intensive properties such as the Depolarization and Lidar Ratio would improve representation of the aerosol optical properties in CAMS.



### ━ ▋ ≥ # = # II = # = II I = = # # ■ II = = # # ■ II = # # # # # #

→ THE EUROPEAN SPACE AGENCY

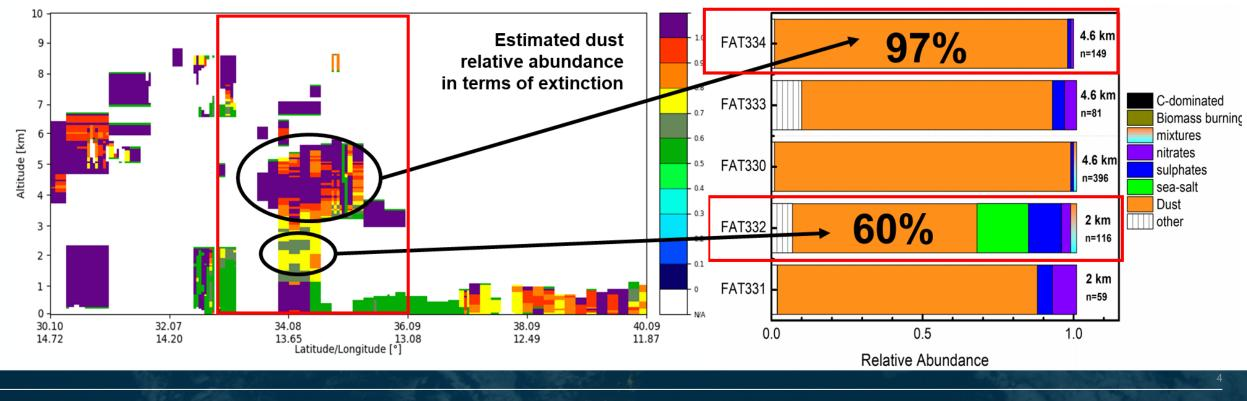
### **Dust products from Cal/Val campaigns**



→ THE EUROPEAN SPACE AGENCY

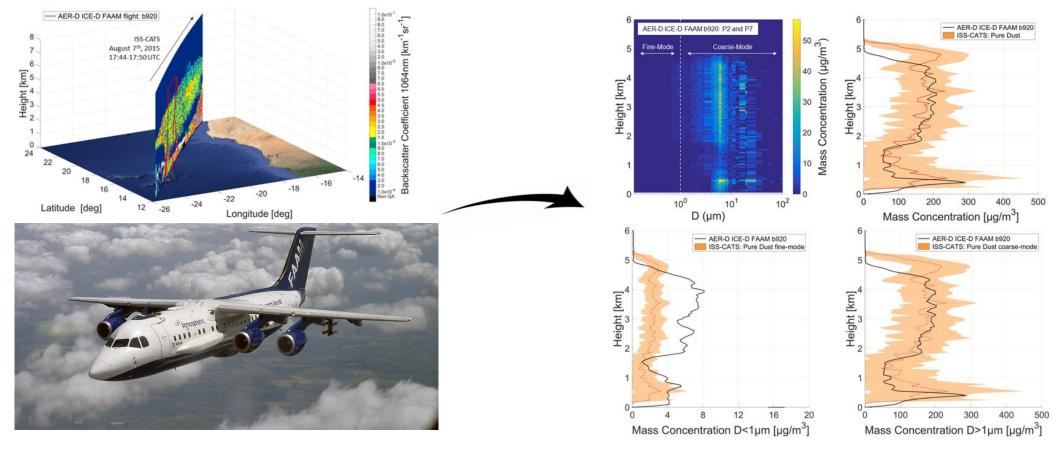
Derivation and validation of the CALIPSO pure-dust product (**A-CARE** ESA study based on **A-LIFE** and **ACTRIS** experimental campaigns)







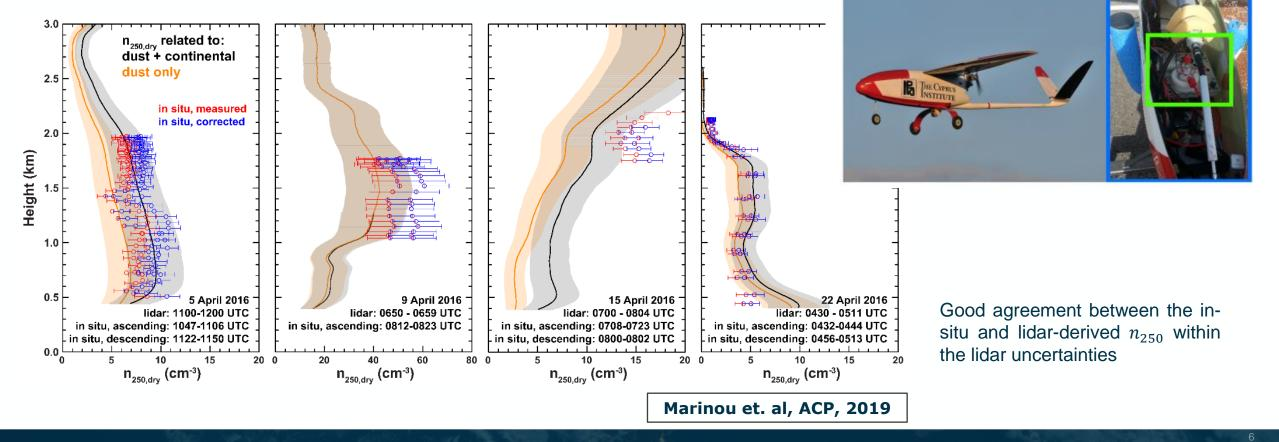
## Derivation and validation of the CALIPSO pure-dust fine/coarse product (AER-D campaign in Cape Verde)



### **Dust IN product**

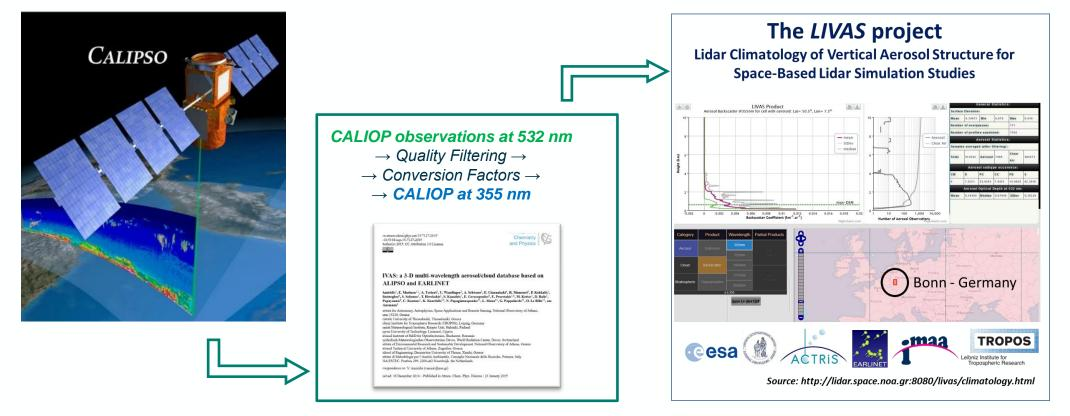


# Derivation and validation of the CALIPSO IN product (BACCHUS Cyprus campaign)



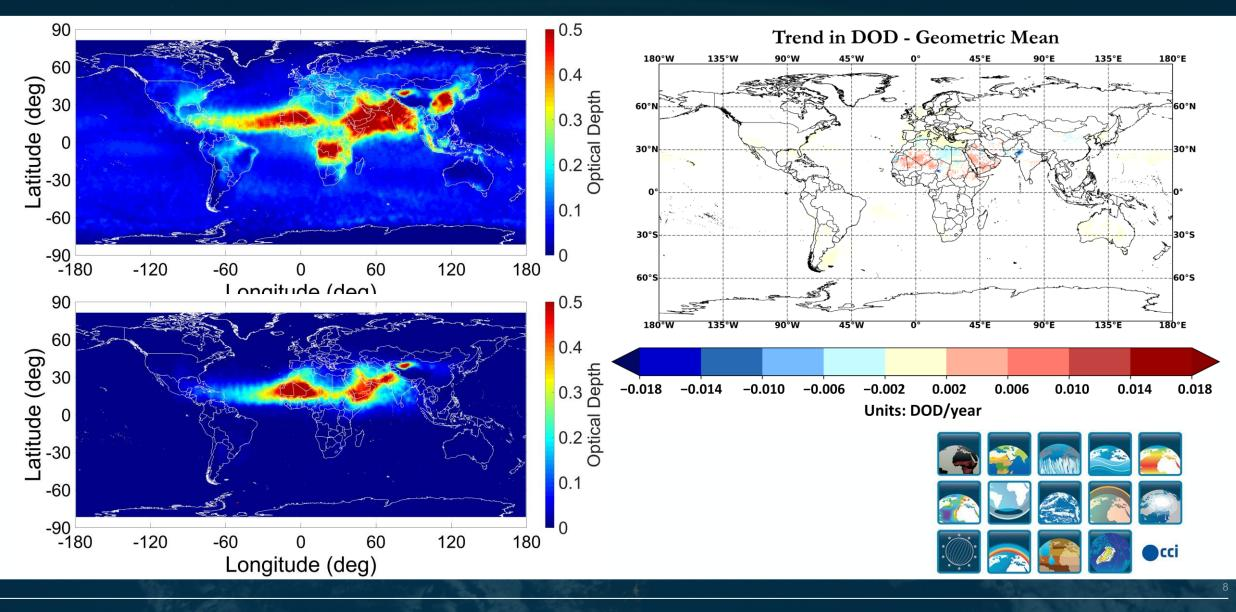


Bridge EarthCARE dust product with corresponding CALIPSO product. Feasible due to the weak wavelength dependence (355-532nm) for dust and trustworthy aerosol typing through depolarization (ESA-LIVAS study)



### Bridging EarthCARE with CALIPSO (LIVAS)





### 

### **Dust deposition studies**



### 

Derivation of dust deposition product using aerosol profiling from EarthCARE (being applied for ESA using CALIPSO in DOMOS study)

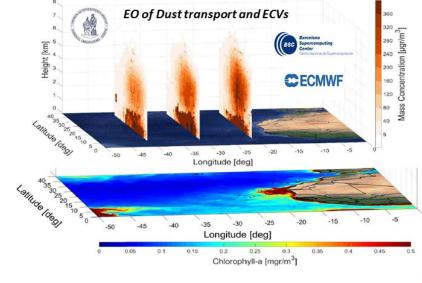


### Dust-Ocean modelling & Observing Study (ESA-AO/1-10546/20/I-NB)

### D 🥥 M O S

### Effects of dust depositions on open sea productivity:

- · Dust depositions drive a series of complex biogeochemical processes.
- Mineral dust includes iron (Fe) that dissolves to produce nutrients.
- Upwelling of N and P and surface depositions of Fe are the main nutrients in open sea.
- Fishery : Changes in phytoplankton and algae affect local fishery properties.
- Climate Change: Phytoplankton removes CO<sub>2</sub> (green gas) from the atmosphere.

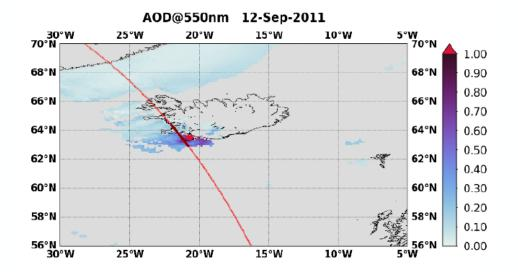




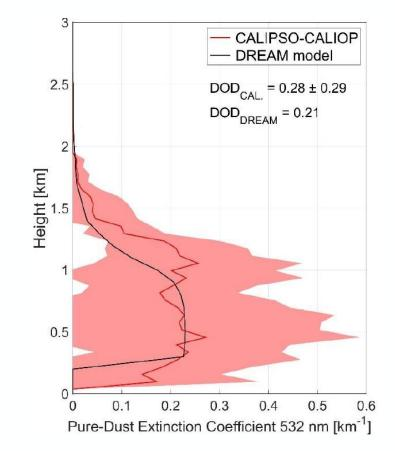


### New dust sources (including anthropogenic)





MODIS–Aqua AOD at 550 nm representing dust pattern over the period of 11–13 September 2011. The red line on the 12 September image shows the only available CALIPSO overpass



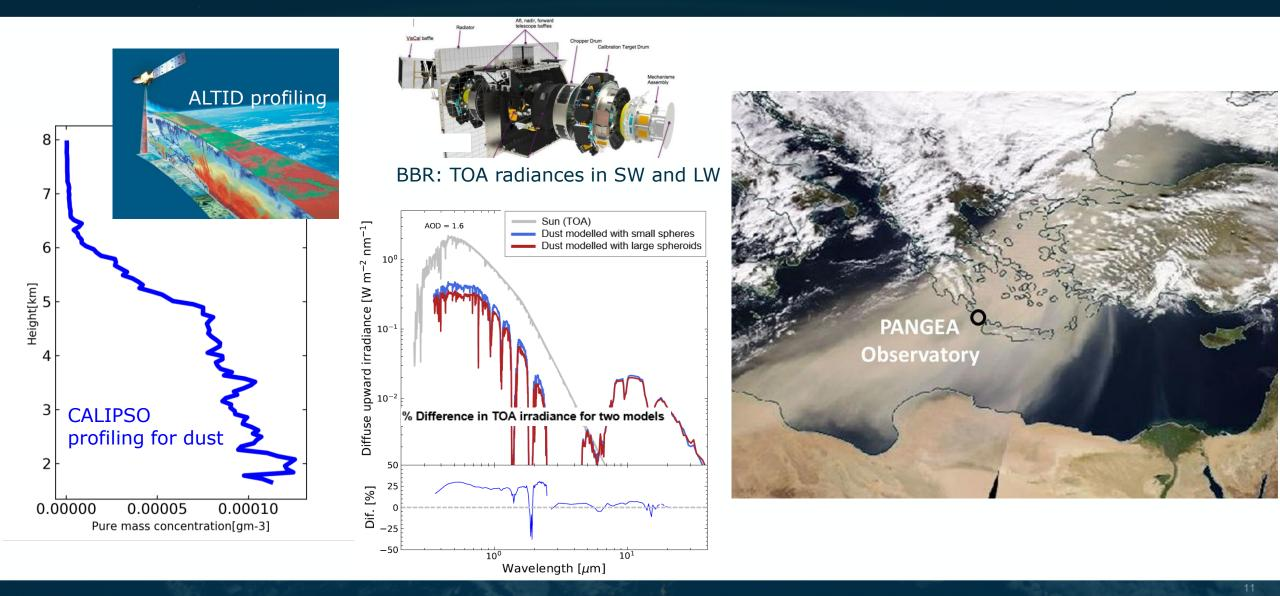
CALIPSO-based pure-dust and DREAM pure-dust extinction coefficient at 532 nm vertical profiles averaged over the CALIPSO path for 12 September 2011.

### Cvetcovic et al. – ACPD

### → THE EUROPEAN SPACE AGENCY

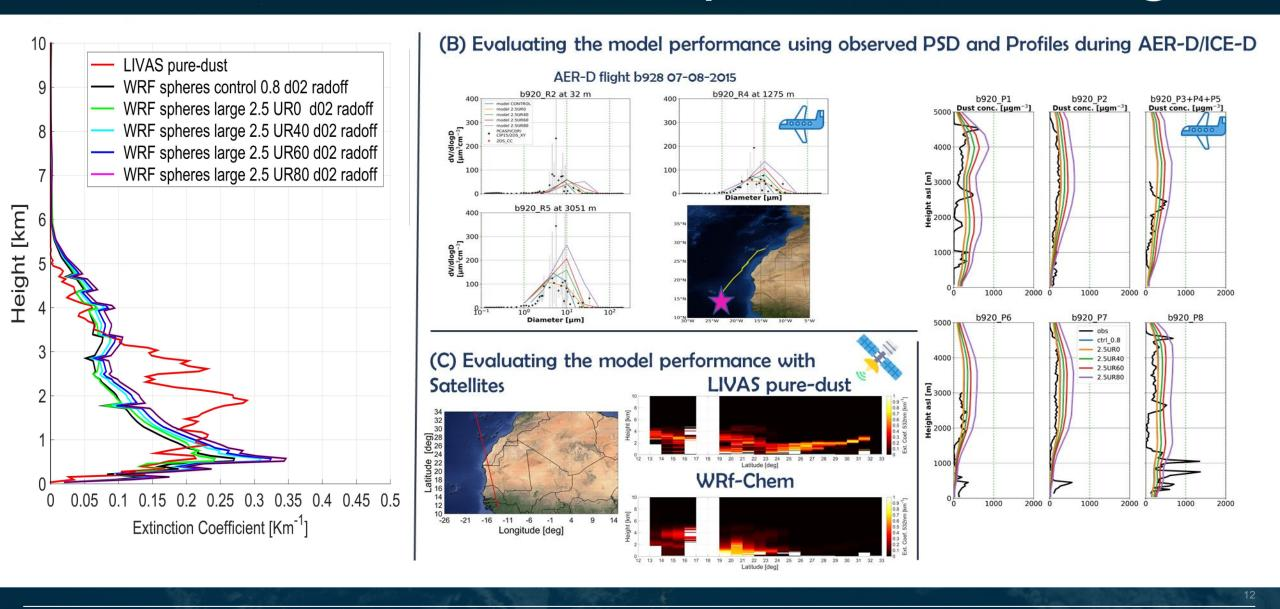
### Radiative impact of dust in models – Closure studies





→ THE EUROPEAN SPACE AGENCY

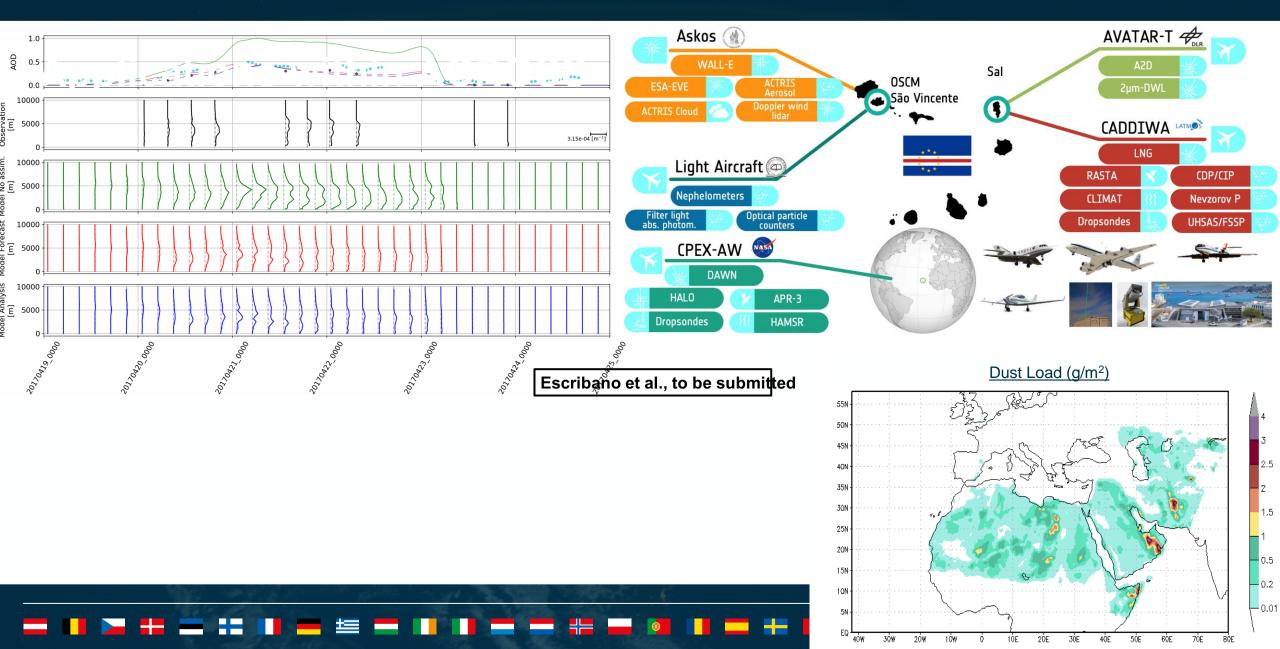
### **Evaluation of dust models and new parameterizations**



esa

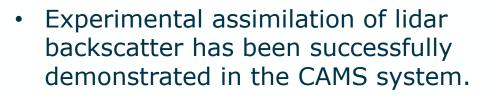
### Data assimilation for improving dust transport forecasts

· e e sa



### CAMS data assimilation (slide from Angela Benedetti)





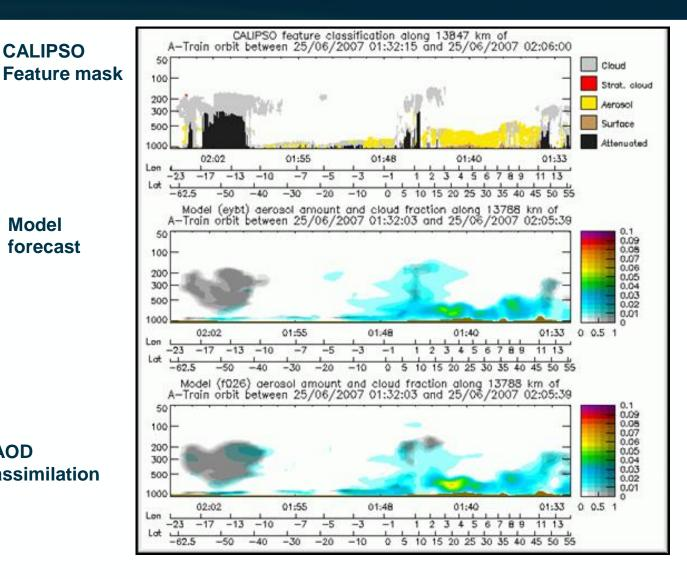
- What is adjusted is the aerosol total mass, while the optical properties are kept constant
- Developing the assimilation of lidar ratio in which the optical properties are modified during the minimization would be a revolutionary step

AOD assimilation

**CALIPSO** 

Model

forecast



- Ground-based aerosol remote sensing (multi-wavelength lidars, sunphotometers, polarimeters)
- Airborne in-situ measurements of size distributions, absorption, analysis of samples, CCN/IN (deploying drones and research aircrafts)
- Surface in-situ for dust and deposition (including buoys)
- Surface radiation measurements (BOA, i.e. BSRN)